## UND

## University of North Dakota UND Scholarly Commons

Sanborn Maps of North Dakota

Elwyn B. Robinson Department of Special Collections

7-1939

Harvey, 1939

Sanborn Map Company

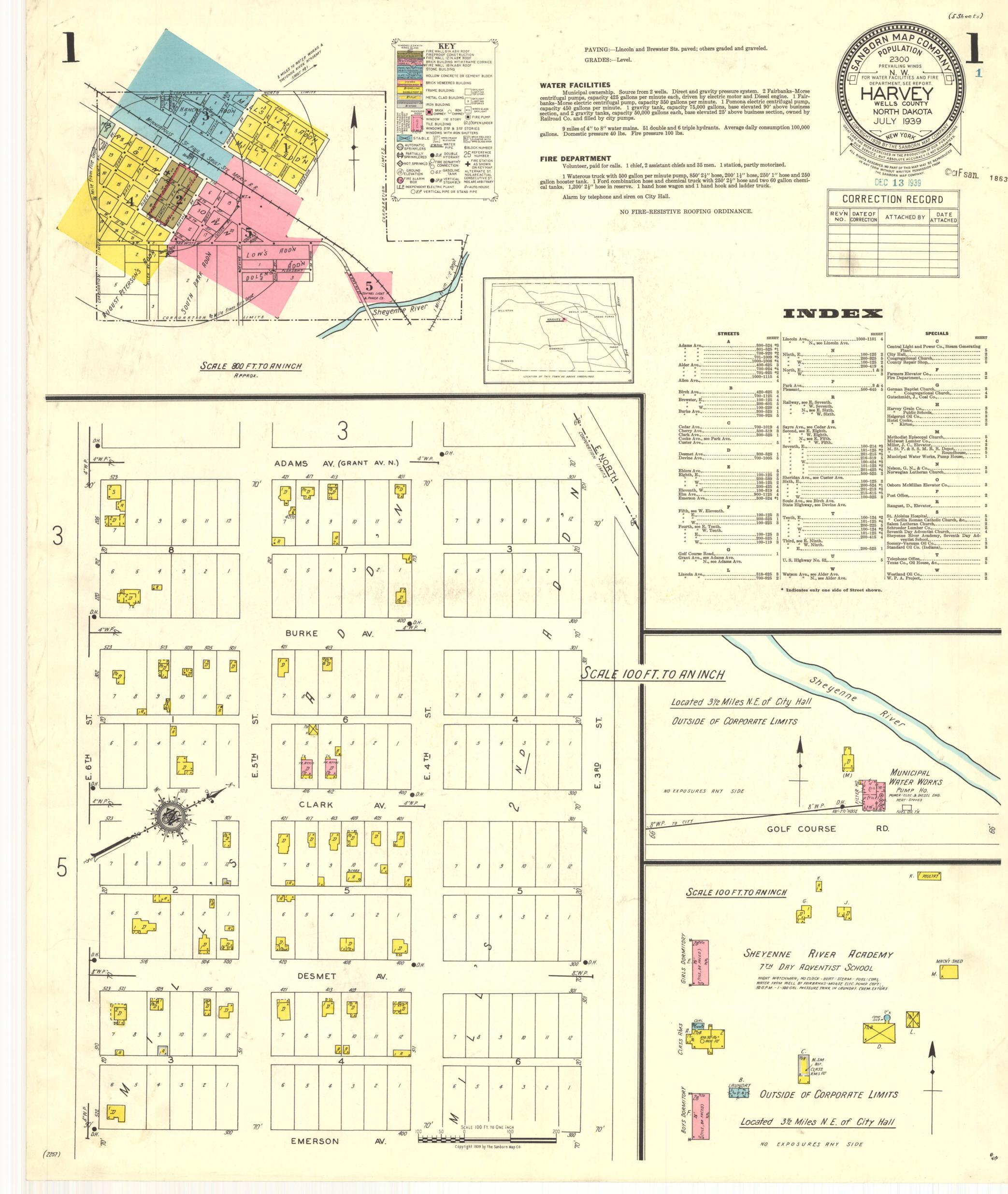
How does access to this work benefit you? Let us know!


Follow this and additional works at: https://commons.und.edu/sanborn-maps

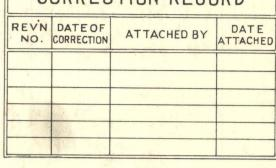
## **Recommended Citation**

Sanborn Map Company, "Harvey, 1939" (1939). *Sanborn Maps of North Dakota*. 142. https://commons.und.edu/sanborn-maps/142

This Book is brought to you for free and open access by the Elwyn B. Robinson Department of Special Collections at UND Scholarly Commons. It has been accepted for inclusion in Sanborn Maps of North Dakota by an authorized administrator of UND Scholarly Commons. For more information, please contact und.commons@library.und.edu.







	-	
STREETS	SHEET	SPECIALS
SHEET	Lincoln Ave.,1000-1101 4 " " N., see Lincoln Ave.	SHEET
Adams Ave.,300-524 *3	" " N., see Lincoln Ave.	Central Light and Power Co., Steam Generating
" " " 301-525 *1	N	Plant, 5
100-520 -2	Ninth, E.,	City Hall, 2
" " <u>701–1009</u> *5 " " <u>1000–1008</u> *4	" " <u>200–325</u> 5 " W.,100–125 2	Congregational Church, 2
Alder Ave. 400–625 3	" W.,	County Repair Shop, 5
<i>" " " " " " " " " " " "</i>	" " 200–419 4 North, E.,	F
" " "701–925 *2 " "1000–1115 4	" W., 8	Farmers Elevator Co.,
Allen Ave	P	Fire Department, 2
	Park Ave.,3 & 4	G
Birch Ave.,420-625 3	Pleasant,	German Baptist Church, 3
"""" 700–1125 4	P	" Congregational Church, 4 Gutschmidt, J., Coal Co., 3
Brewster, E., 100-125 4 " 200-605 5 " W., 100-229 4	Railway, see E. Seventh.	Guischiniut, S., Obai Ob.,
" " <u>200–605</u> 5	" " W. Seventh.	H
Burke Ave.,	" N., see E. Sixth. " " W. Sixth.	Harvey Grain Co., 8 "Public Schools, 5
" "	" " " W. Sixth.	Helgerud Oil Co., 8
	s	Hotel Cooke, 2
Cedar Ave.,700-1019 4	Sayre Ave., see Cedar Ave.	" Kirton,
Cherry Ave.,	Second, see E. Eighth. " W. Eighth.	M
Clark Ave., 300–525 1 Cooke Ave., see Park Ave.	" " W. Eighth.	Methodist Episcopal Church,5
Cooke Ave., see Park Ave. Custer Ave., 5	" N., see E. Fifth. " " W. Fifth.	Midwest Lumber Co., 4
	G	Miller, J. C., Elevator, 3
D Desmet Ave	Seventh, E.,	M. St. P. & S. S. M. R. R. Depot, 3 " " Roundhouse, 5
Desimet Ave.,		Municipal Water Works, Pump House, 1
Dorme 1100,	" TY 100 494 *9	N
E	"""" 101–125 *2	Nelson, G. N., & Co., 3
Ehlers Ave., 5	" " " " " " " " " " " " " " " " " " "	Norwegian Lutheran Church, 5
Eighth, E.,	Sheridan Ave., see Custer Ave.	
" W 100 195 9	Sixth E 100-125 2	
" " " " " " " " " " " " " " " " " " "	a a200–524 *1 a a201–213 *3	Osborn McMillan Elevator Co.,
Eleventh, W.,	" " 915_615 *5	P
Emerson Ave.,	" W	Post Office, 2
	Soule Ave., see Birch Ave. State Highway, see Devine Ave.	R
F	State Highway, see Devine Ave.	Raugust, D., Elevator,
Fifth, see W. Eleventh. " E.,	T	S
<i>" " " " " </i>	Tenth, E.,	St. Aloisius Hospital, 5 " Cecilia Roman Catholic Church, &c., 5
" W.,	$\begin{array}{cccccccccccccccccccccccccccccccccccc$	Salem Lutheran Church.
Fourth, see E. Tenth. " " W. Tenth.	" W. 100–124 *2	Schroeder Lumber Co.,2 Seventh Day Adventist Church,4
" E100-125 3		Seventh Day Adventist Church,4 Sheyenne River Academy, Seventh Day Ad-
"" "200-525 1	"" "200-415 4 Third, see E. Ninth.	ventist School.
" W.,	" " TIT NT: +h	Socony-Vacuum Oil Co.,
G	" E.,	Standard Oil Co. (Indiana),
Golf Course Road, 1	T	T
Grant Ave., see Adams Ave. " " N., see Adams Ave.	U. S. Highway No. 52,	Telephone Office, 2
IV., See Adams Ave.		Texas Co., Oil House, &c.,
L	W	W
Lincoln Ave.,318-625 3	Watson Ave., see Alder Ave.	Westland Oil Co., 3